WEST SUSSEX COUNTY COUNCIL ((ARUN DISTRICT)

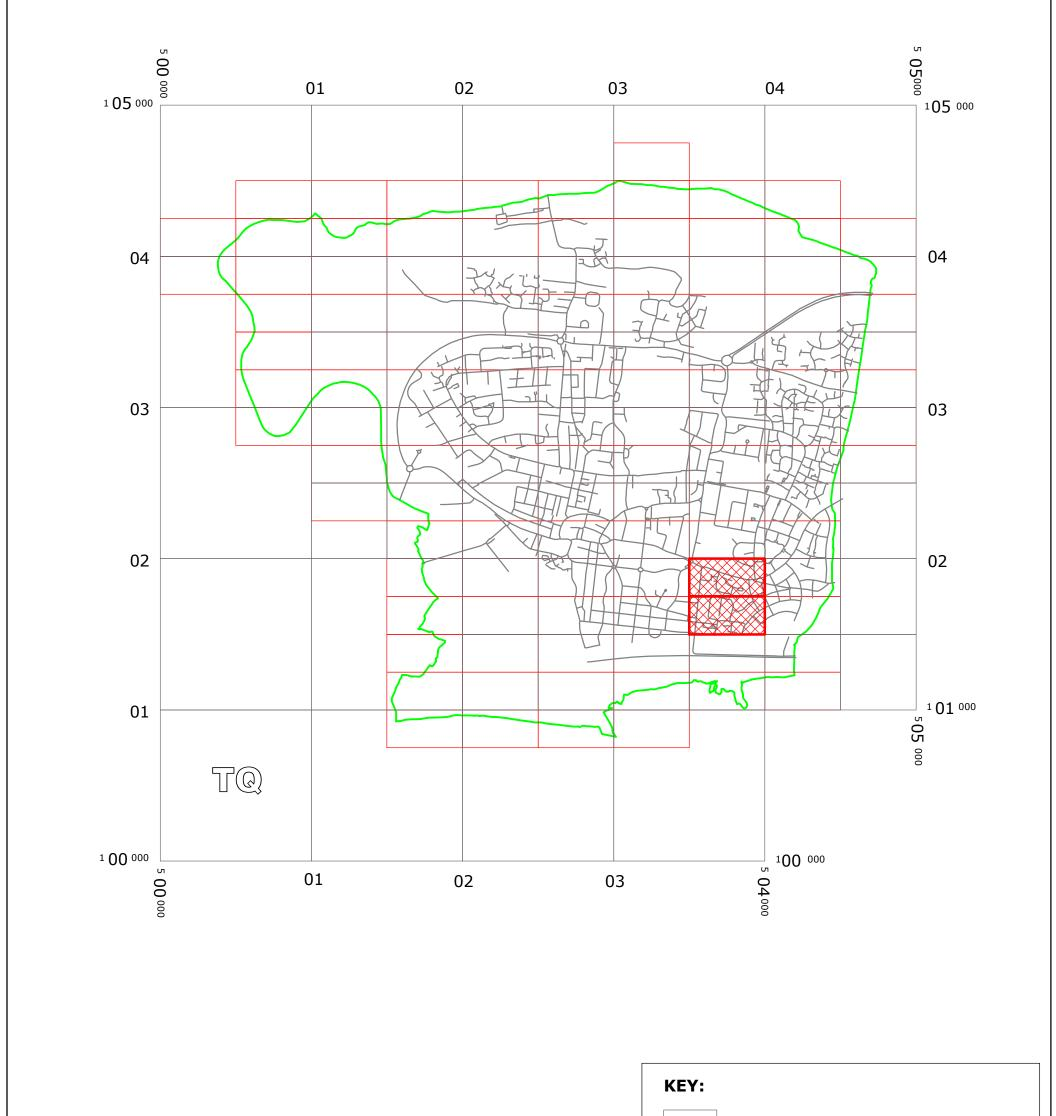
(PARKING PLACES AND TRAFFIC REGULATION)

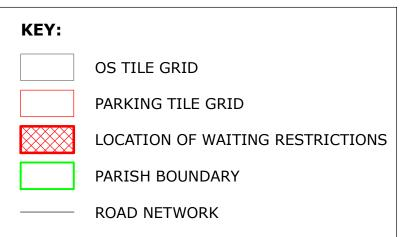
(CONSOLIDATION) ORDER 2010)

(LITTLEHAMPTON: NORFOLK ROAD AMENDMENT) ORDER 2015



LITTLEHAMPTON: LOCATION OF WAITING RESTRICTIONS







West Sussex County Council Residents & Environmental Services The Grange, Tower Street Chichester West Sussex PO19 1RH WEST SUSSEX COUNTY COUNCIL ((ARUN DISTRICT) (PARKING PLACES AND TRAFFIC REGULATION)

(CONSOLIDATION) ORDER 2010)

(LITTLEHAMPTON: NORFOLK ROAD AMENDMENT) ORDER 2015

LOCATION OF WAITING RESTRICTIONS

SCALE: 1:25,000 DATE: 07/09/2015

Ν

Key for Waiting Restrictions

All areas over which the provision of the orders apply are defined by the shaded areas as shown on the following plans plus a contiguous area not indicated on the plans of verge and/or footway between the carriageway edge and the highway boundary. The plans in this schedule are based upon grid references of the Ordnance Survey National Grid defined by the OSGB 36 triangulation.

Prohibition of waiting at any time



WEST SUSSEX COUNTY COUNCIL ((ARUN DISTRICT) (PARKING PLACES & TRAFFIC REGULATION) (CONSOLIDATION) ORDER 2010)

(LITTLEHAMPTON: NORFOLK ROAD AMENDMENT) ORDER 2015

West Sussex County Council in exercise of their powers under Sections 1 (1) 2 (1) and (2), 4 (2), 45, 46, 49 and 53 and Part IV of Schedule 9 of the Road Traffic Regulation Act 1984 ("the Act") as amended and of all other enabling powers and after consultation with the Chief Officer of Police in accordance with Part III of Schedule 9 to the Act hereby make the following Order:-

- 1. This Order shall come into operation on the Seventh day of September 2015 and may be cited as "West Sussex County Council ((Arun District) (Parking Places & Traffic Regulation) (Consolidation) Order 2010) (Littlehampton: Norfolk Road Amendment) Order 2015".
- 2. The "West Sussex County Council (Arun District) (Parking Places & Traffic Regulation) (Consolidation) Order 2010" is hereby amended by the replacement of the plans specified in the First Schedule to this Order, with the plans specified in the Second Schedule, attached hereto.

FIRST SCHEDULE Plans to be Replaced

TQ0301NEN (Issue Number 2) TQ0301NES (Issue Number 2)

SECOND SCHEDULE Replacement Plans

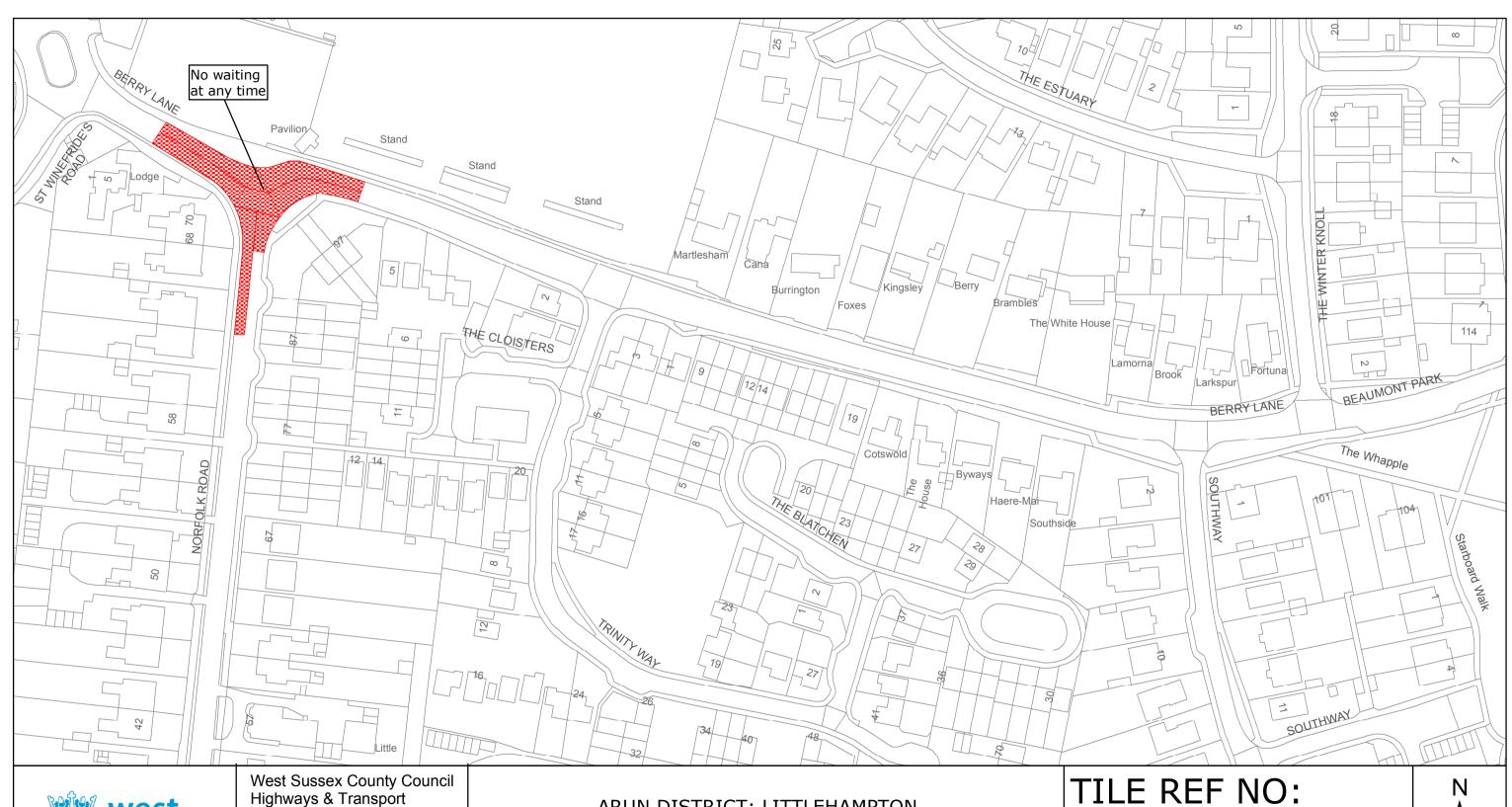
TQ0301NEN (Issue Number 3) TQ0301NES (Issue Number 3)

THE Common Seal of THE WEST SUSSEX COUNTY COUNCIL was hereto affixed the

THIRD

day of SEPTEMBER 2015

Authorised Signatory Junates JEA1406-MM





West Sussex County Council Highways & Transport The Grange Tower Street Chichester West Sussex PO19 1RH

ARUN DISTRICT: LITTLEHAMPTON

WAITING RESTRICTIONS

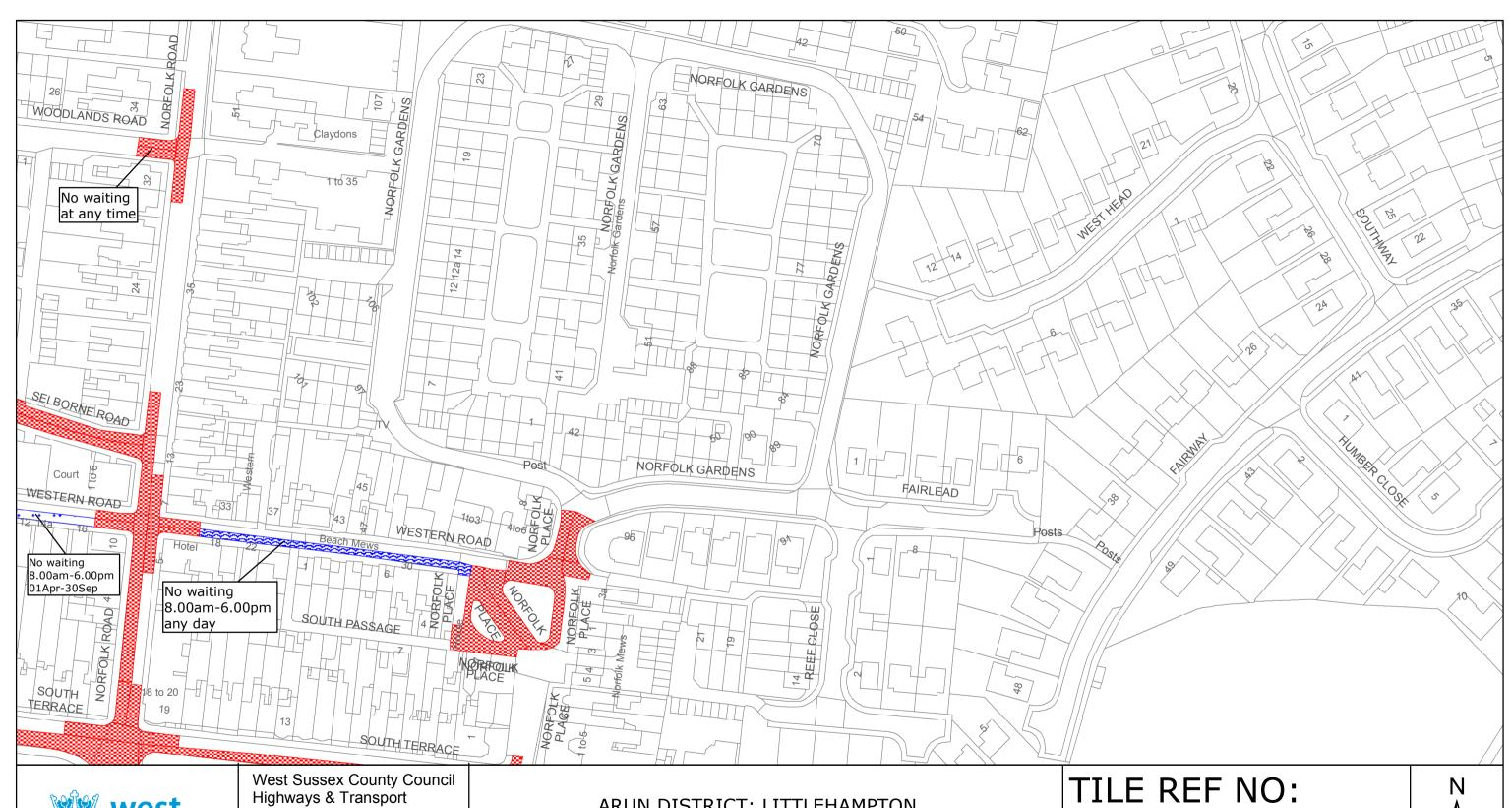
SHEET ISSUE NO 3
SHEET ACTIVE FROM - 07/09/2015

TQ0301NEN

SCALE: 1:1250 at A3 size

Reproduced from or based upon 2013 Ordnance Survey material with permission of the Controller of HMSO (c) Crown Copyright reserved.

Unauthorised reproduction infringes Crown copyright and may lead to prosecution or civil proceedings West Sussex County Council Licence No. 100023447





West Sussex County Council Highways & Transport The Grange Tower Street Chichester West Sussex PO19 1RH

ARUN DISTRICT: LITTLEHAMPTON
WAITING RESTRICTIONS

TQ0301NES

SHEET ISSUE NO 3 SHEET ACTIVE FROM - 07/09/2015 SCALE: 1:1250 at A3 size

Reproduced from or based upon 2013 Ordnance Survey material with permission of the Controller of HMSO (c) Crown Copyright reserved.

Unauthorised reproduction infringes Crown copyright and may lead to prosecution or civil proceedings West Sussex County Council Licence No. 100023447